Appendix A

Background Information

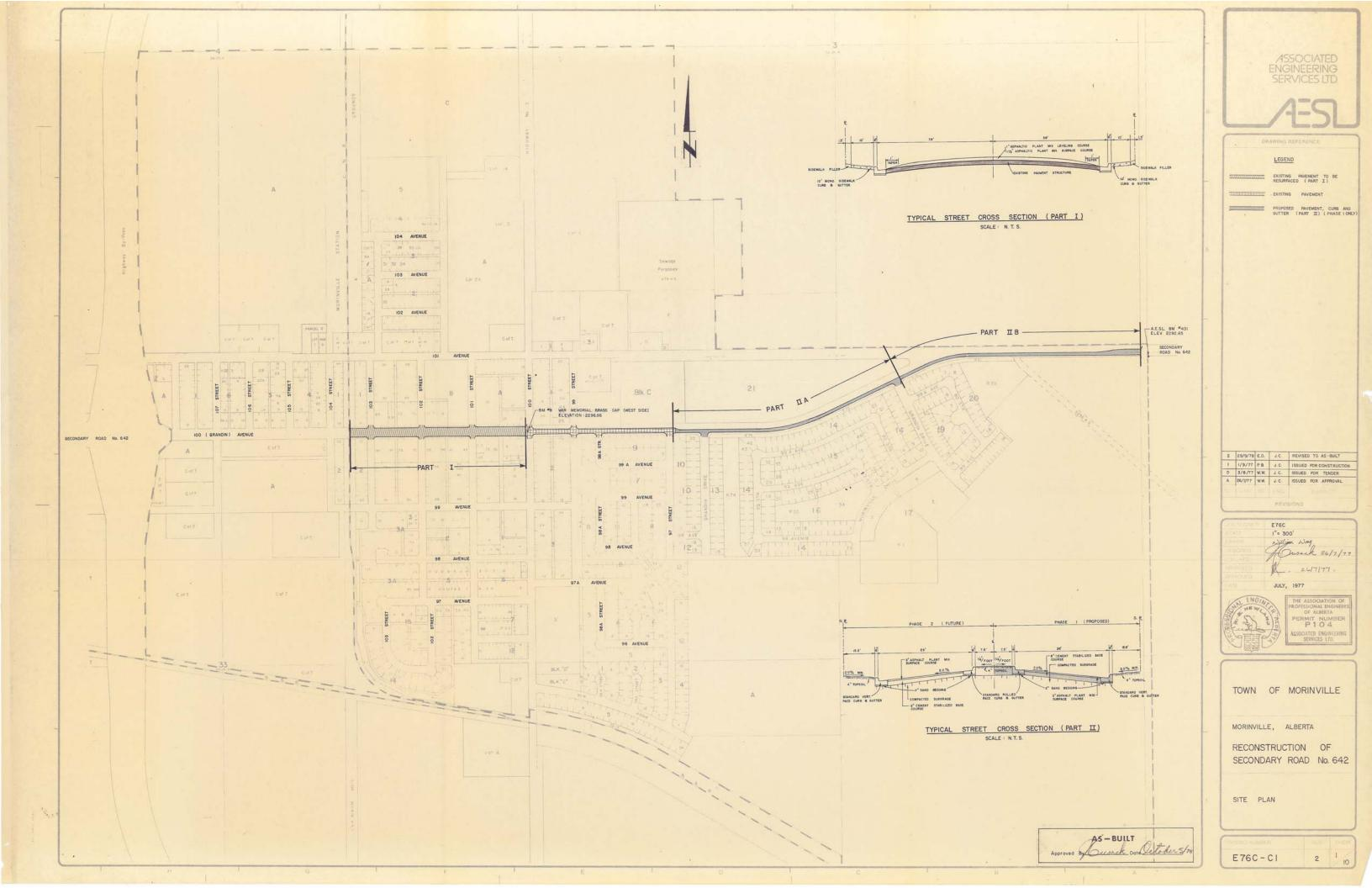
Design / As-Built Plans – Reconstruction of Highway 642 (100 Avenue); 10 Plans Alignment Options – Highway 642 (100 Avenue)

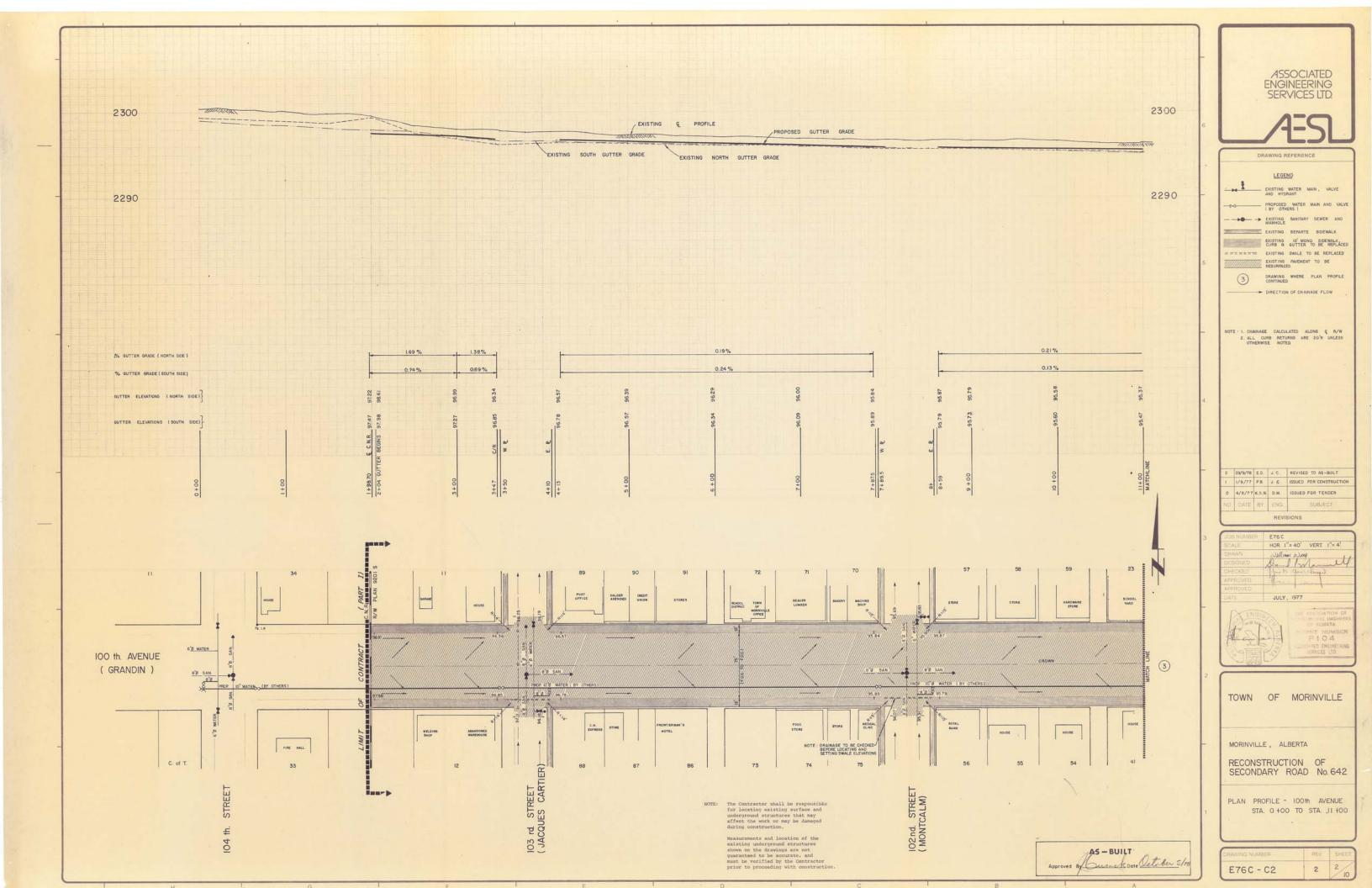


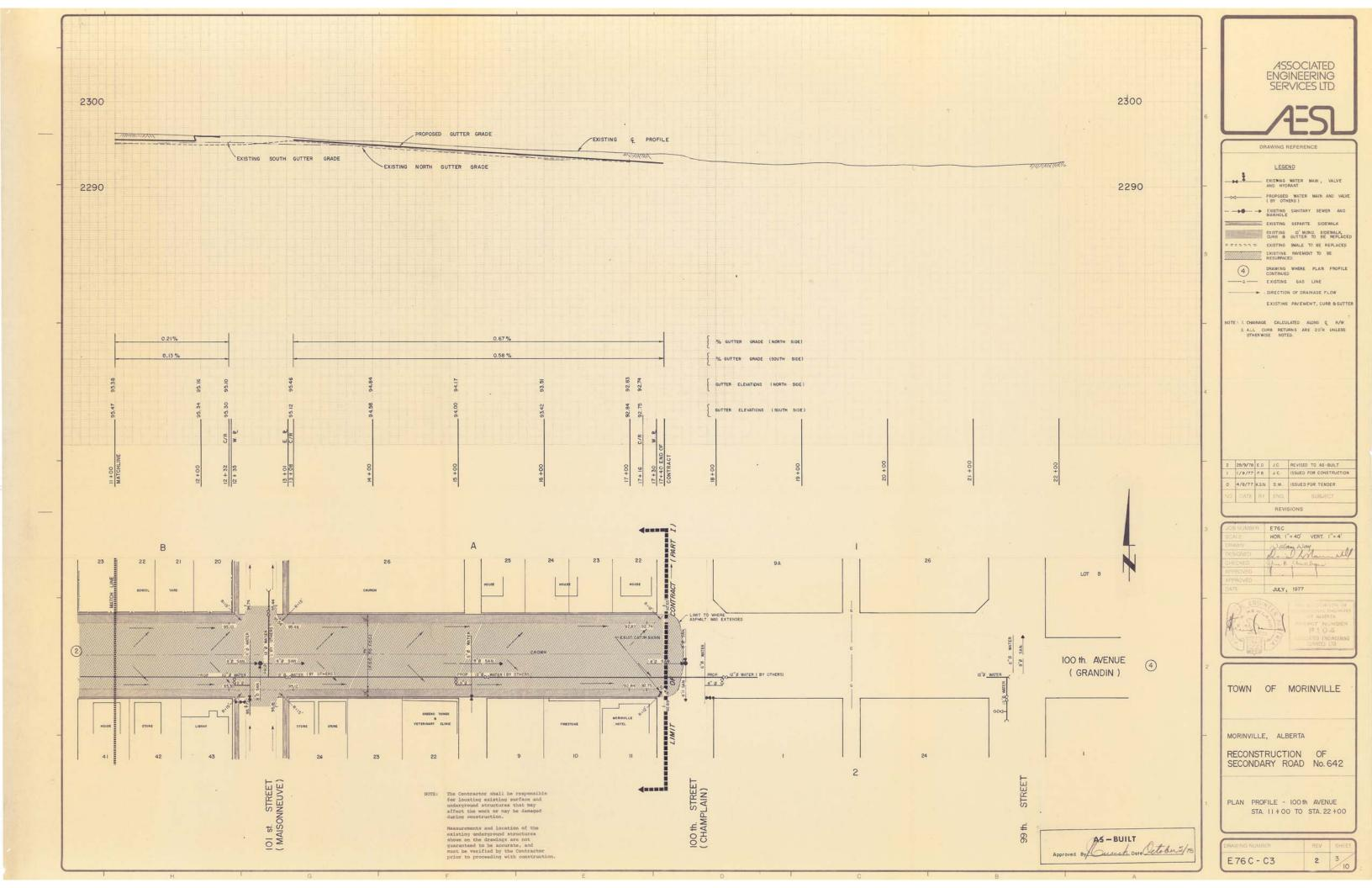
Design / As-Built Plans

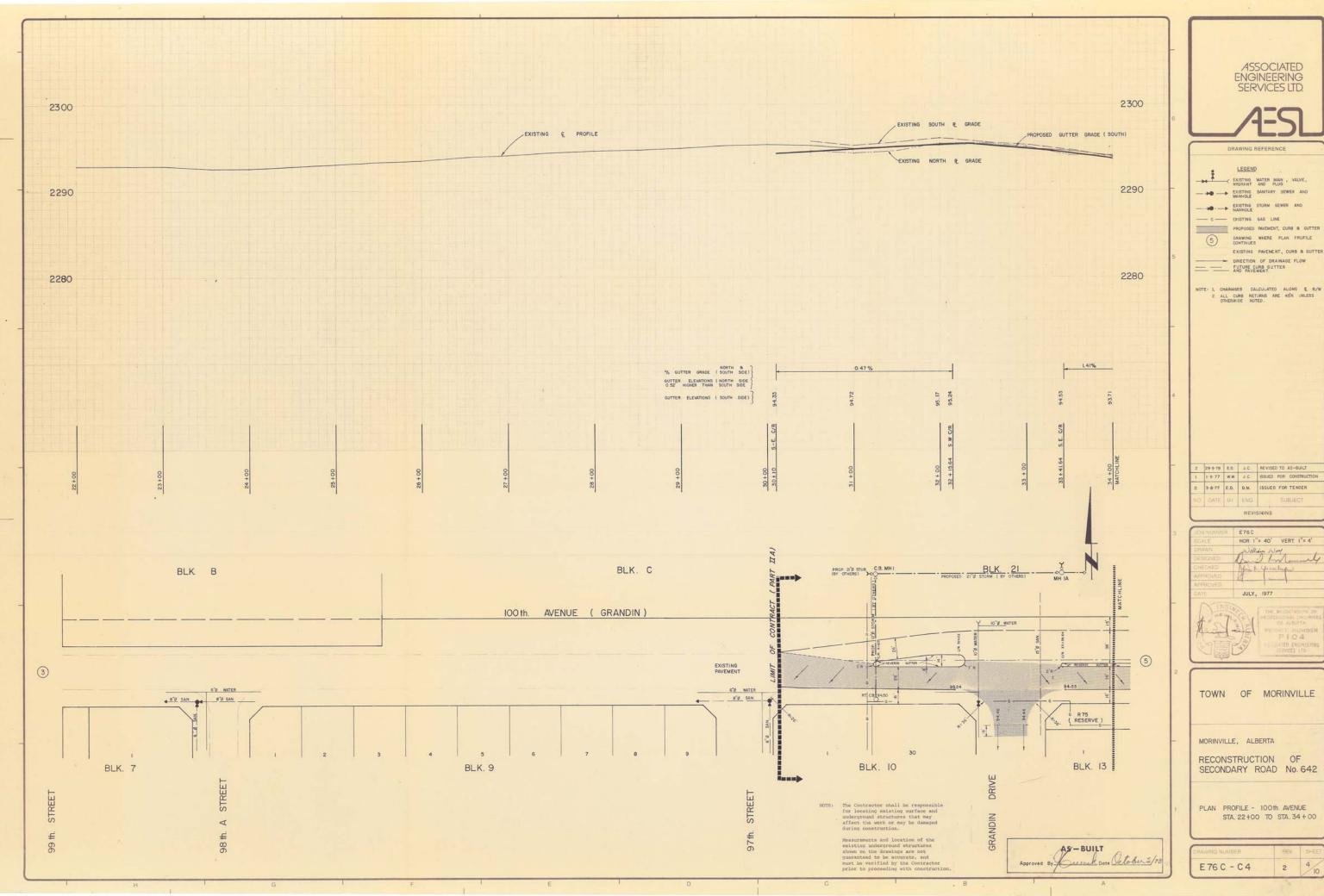
Reconstruction of Highway 642 (100 Avenue); 10 Plans

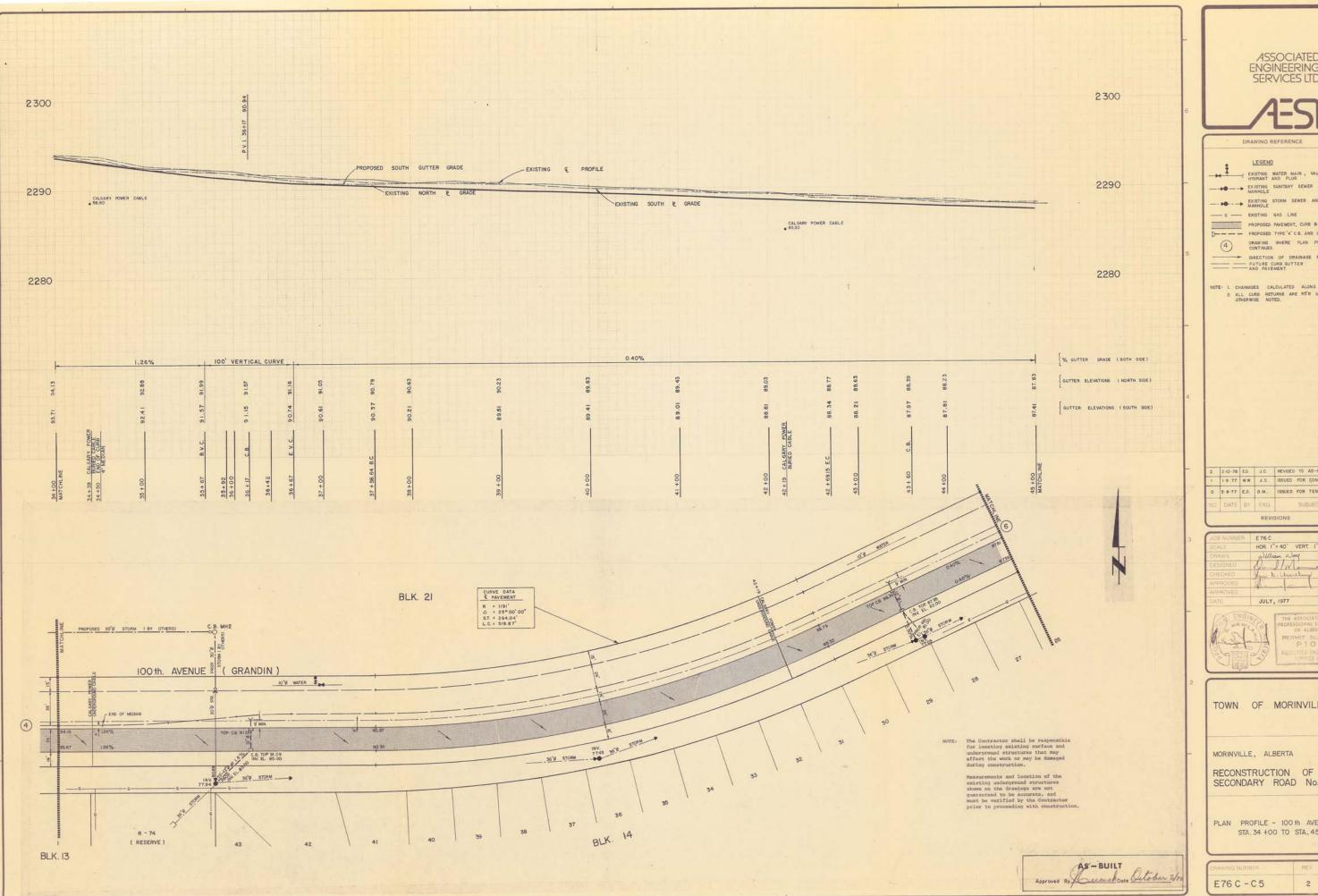

















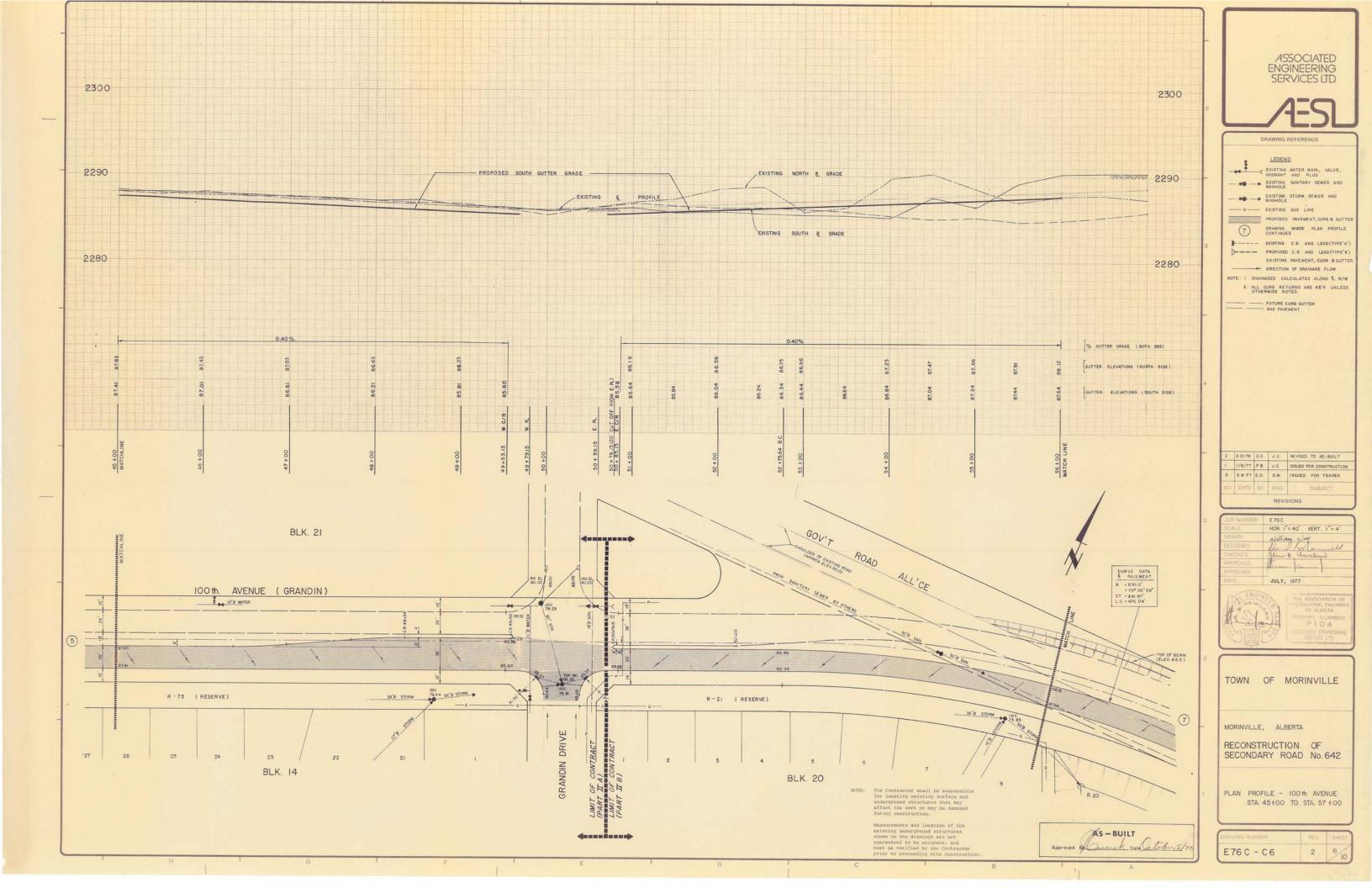


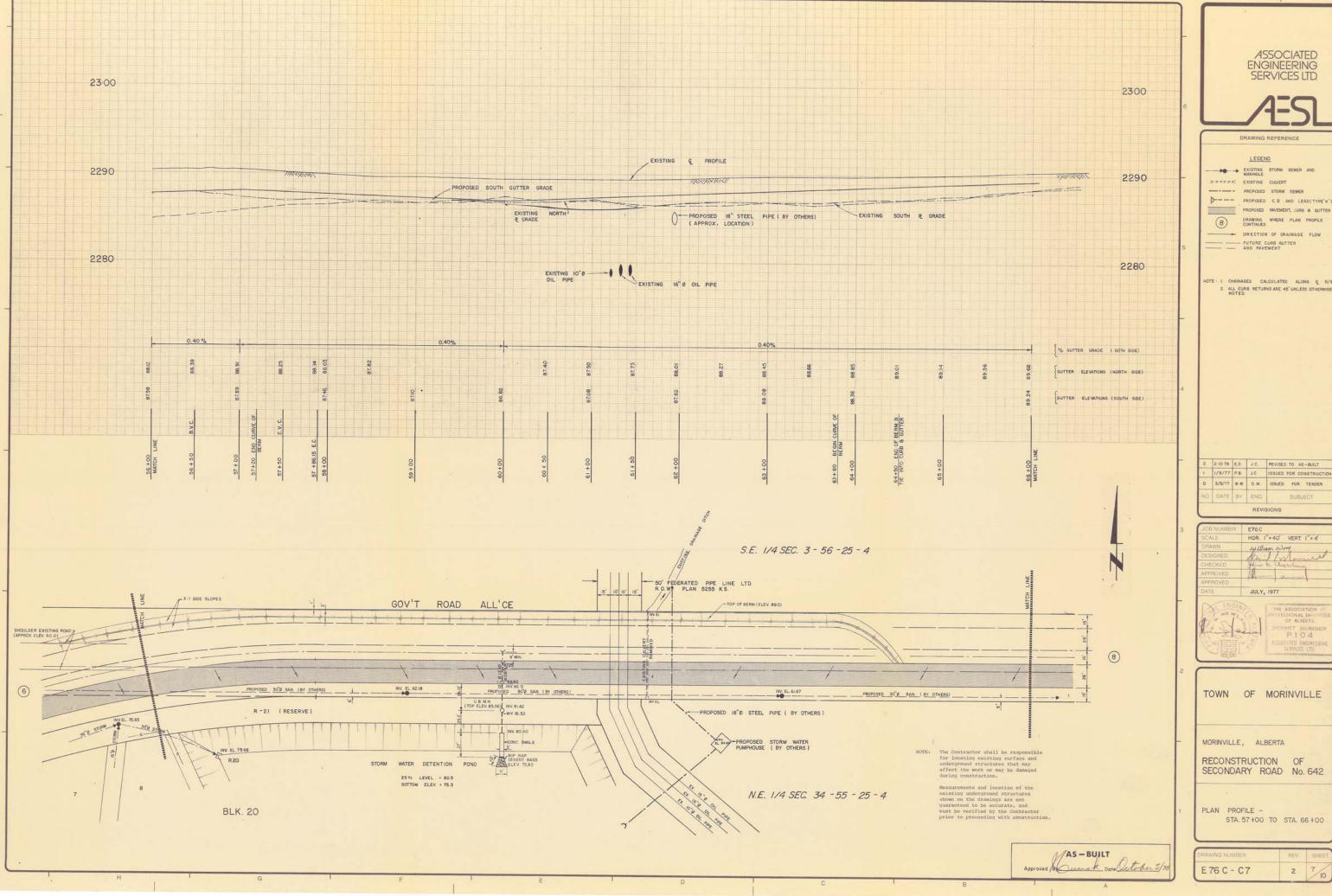
TOWN OF MORINVILLE

SECONDARY ROAD No. 642

PLAN PROFILE - 100 th AVENUE STA. 34 +00 TO STA. 45 +00

DRAWING NUMBER	REV	SHEET
E76 C - C5	2	5/10





ASSOCIATED ENGINEERING SERVICES LTD.

- DIRECTION OF DRAINAGE FLOW

NOTE: I. CHAINAGES CALCULATED ALONG Q. R/W 2. ALL CURB RETURNS ARE 45" UNLESS OTHERWISE MOTED.

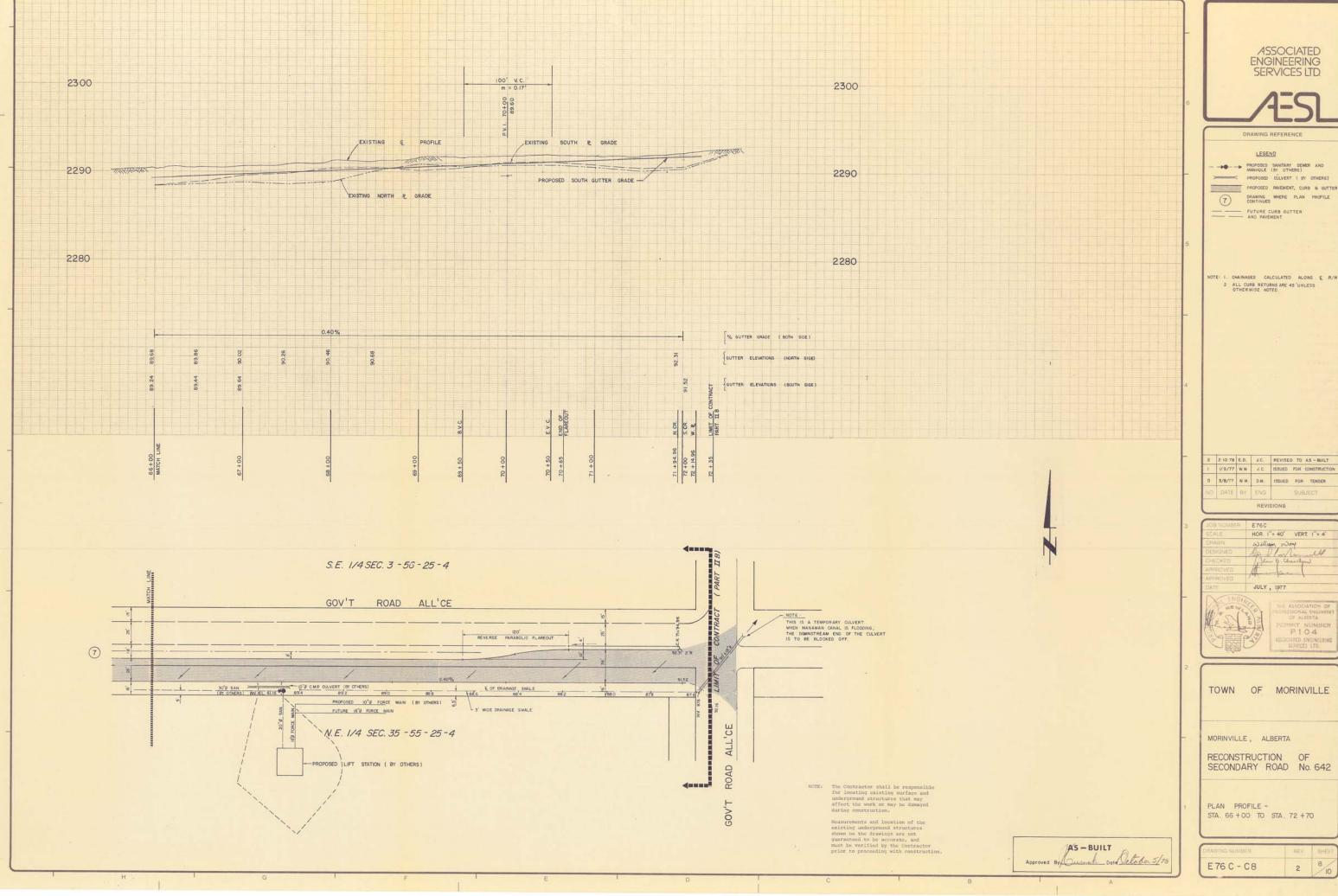
2-10-78 E.D. J.C. REVISED TO AS-BUILT 1/9/77 P.B. J.C. ISSUED FOR CONSTRUC 3/8/77 W.W. D.M. ISSUED FOR TENDER

HOR. I"=40' VERT I"=4' William work

TOWN OF MORINVILLE

SECONDARY ROAD No. 642

2 7/10

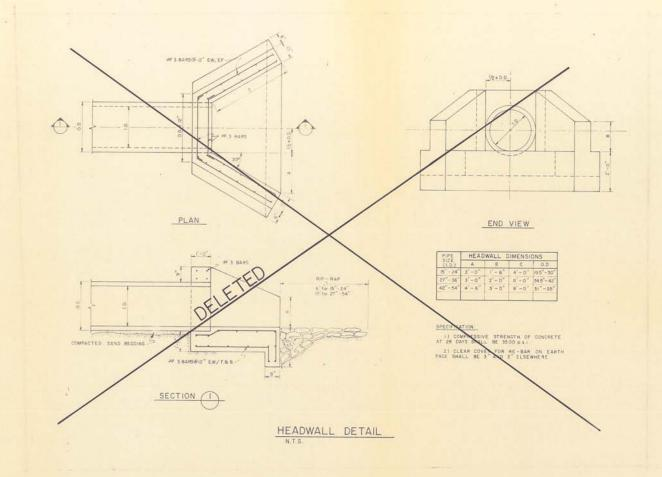


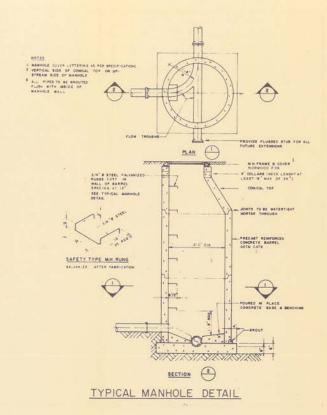
ASSOCIATED ENGINEERING SERVICES LTD.

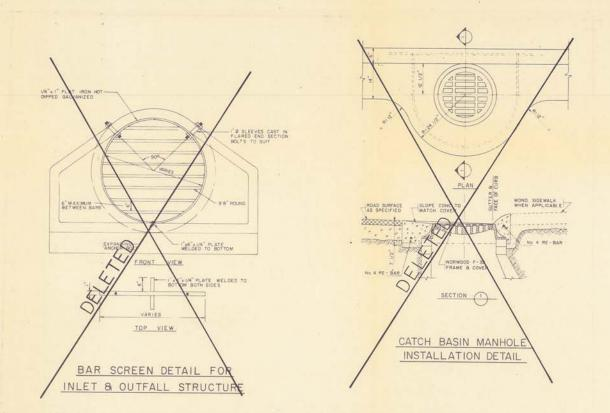
2 2:10:78 E.D. J.C. REVISED TO AS - BUILT 1 1/9/77 W.W. J.C. ISSUED FOR CONSTRUCTION 3/8/77 W.W. D.M. ISSUED FOR TENDER

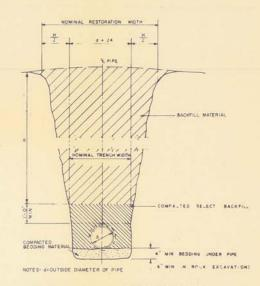
HOR. I"= 40' VERT I"= 4" De Grandy

STA. 66 + 00 TO STA. 72 + 70










TRENCHING AND BEDDING DETAIL
SERVICE CONNECTION & C.B. LEADS

Approved By Lune Dote October 5/13



2	2-10-78	3110	1.0	REVISED TO AS-BUILT
1	1/9/77	P.B.	J.C.	ISSUED FOR CONSTRUCTION
0	3/8/77	W.W.	D.M.	ISSUED FOR TENDER

JOH NUMBER	E76C
SCALE	N.T.S.
DHAWN	Dilliam Word
DESIGNED	Il Manuel
CHECKED	John B. Christman,
APPROVED:	A second
APPROVED	1
DATE	JULY, 1977
No. No.	THE ASSOCIATION OF PURPLE ABERTA PERMIT NUMBER



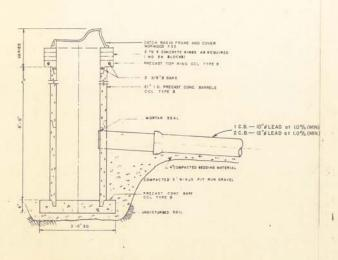
TOWN OF MORINVILLE

MORINVILLE, ALBERTA

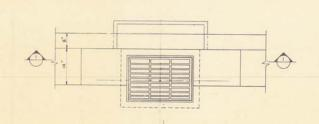
RECONSTRUCTION OF SECONDARY ROAD No. 642

DETAILS

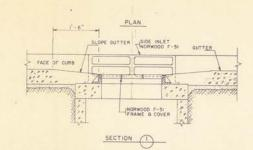
DRAWING NUMBER	747	nev	SHEET
E76C-C9		2	9 10



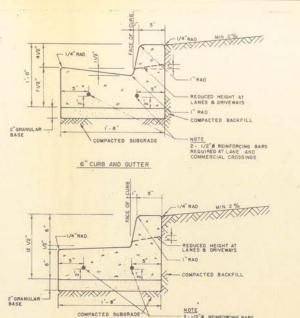
STANDARD 21"Ø CATCH BASIN



TYPE "K" CATCH BASIN

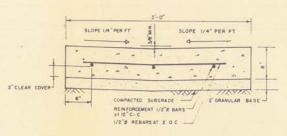


TYPE "K" CATCH BASIN INSTALLATION DETAIL



6" FACE CURB AND GUTTER

6" CURB AND GUTTER-REVERSE SLOPE



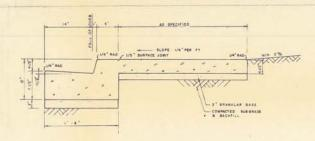
NOTES

1 C. SWALE TO MATCH GUTTER INVERT ELEVATION AT UPSTREAM
END. LOWER THE GUTTER LIP TO MEET SWALE CODE.

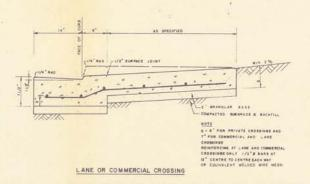
2. SWALE BOOSES TO MATCH GUTTER INVEST ELEVATION ON DOWNSTREAM
GUTTER LIPTO MATCH C. OF SWALE.

3. CHOWN OF FIGURE TO PROPRISE SWACET ACCESS TO
SWALE.

SWALE GUTTER



TYPICAL FACE MONOLITHIC SIDEWALK, CURB AND GUTTER



TYPICAL MONOLITHIC SIDEWALK, CURB AND GUTTER

NOTE: PAVEMENT STRUCTURE DETAILS

ON DRAWING No. E76C - CI



2 2-10-78 E.D. J.C. REVISED TO AS-BUILT 1/9/77 P.B. J.C. ISSUED FOR CONSTRUCTION
3/8/77 W.W. D.M. ISSUED FOR TENDER E760 N.T.S.

TOWN OF MORINVILLE MORINVILLE, ALBERTA

RECONSTRUCTION OF SECONDARY ROAD No. 642

DETAILS

E 76C - CIO

AS - BUILT

Alignment Options

Highway 642 (100 Avenue)



